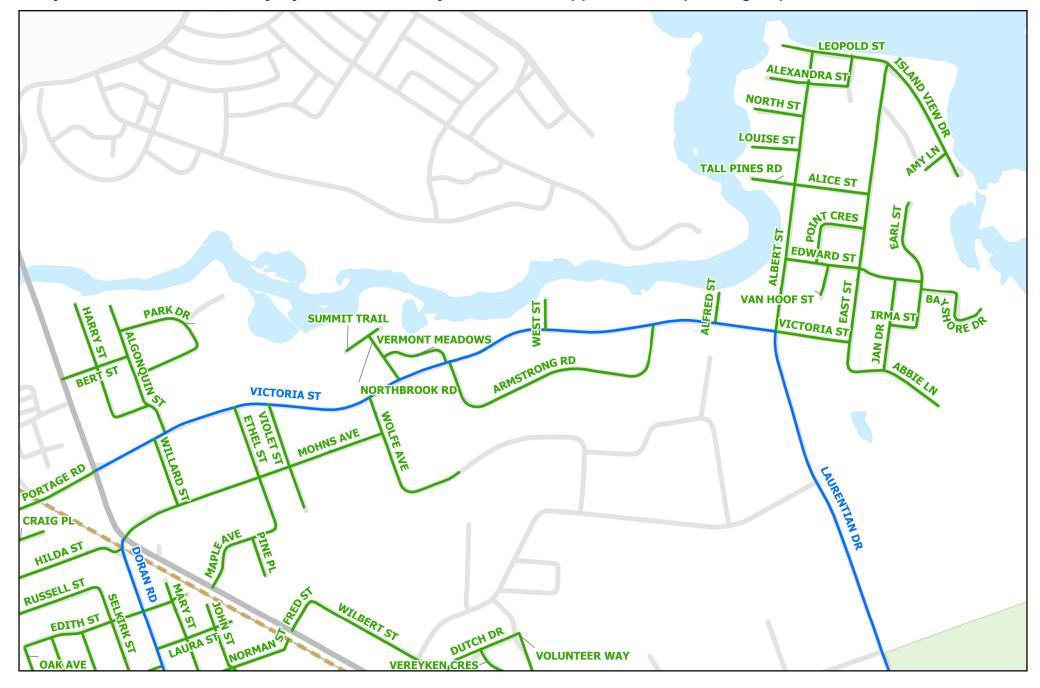
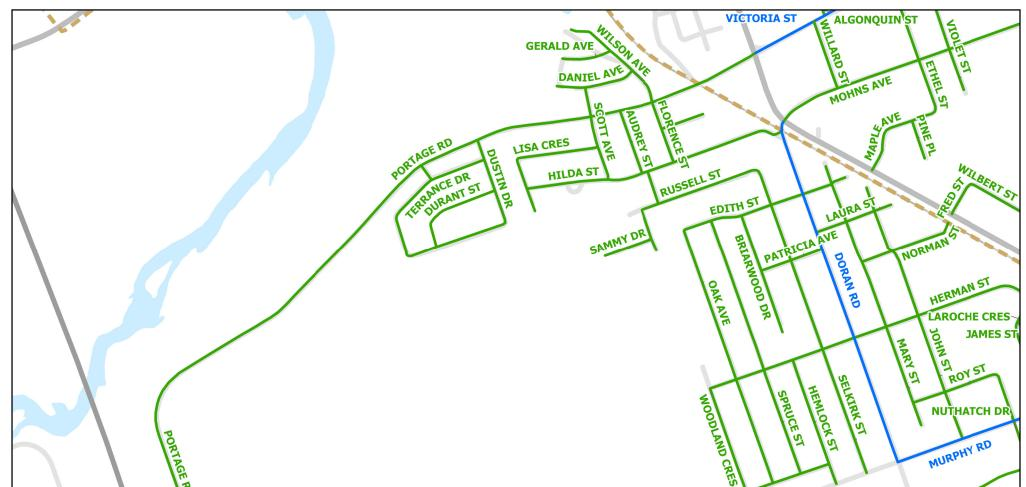
By-law 1597/23, amended by By-law 1664/24 & By-law 1755/25, Appendix C Map 1 - Algonquin Trail ORV Access Route



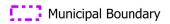


N		MARQUIS DR NILE ST NORDER CRES NILE ST CRES CARDINAL CRES BLUEJAY WAY
0 150 300 Meters	Appendix "C"	Legend

Appendix C Algonquin Trail Off-Road Vehicle Access Route

- County Road Permitted
- Town Road Permitted
- Not Permitted

Algonquin Trail



Town of Petawawa, Public Works Dept Map Publication: 2025-05-06 4:35 PM

Disclaimer: This map is a visual representation of the associated by-law and shall not supersede by-law requirements.

